CAP-1

Trunk Line Curve Speed Improvements

APPROXIMATE **\$\$\$\$\$**

DESCRIPTION

Upgrade Draper-Ballpark from 55 MPH to 65 MPH where feasible, requires replacement of oldest TRAX fleet to accrue full benefits.

BENEFITS



ECONOMIC DEVELOPMENT



IMPROVED TRAVEL TIME





INCREASED



GREATER SERVICE SPAN



MORE ACCESS TO JOBS, SERVICES, & HOUSING

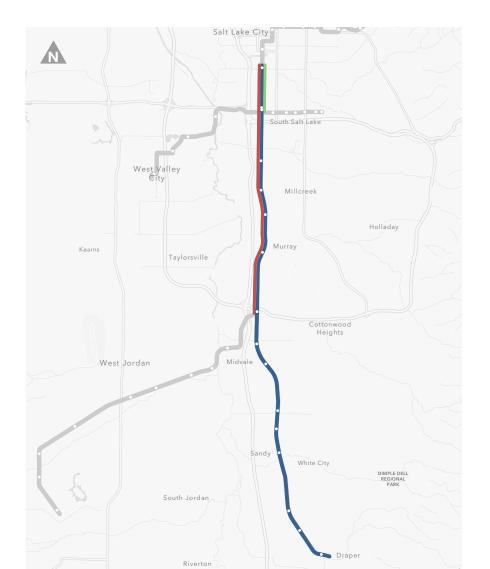
IMPROVED FREQUENCY



IMPROVED RELIABILITY



SERVES NEW MARKETS



Future of Light Rail Study



All-night Green Line Service to Airport

Future of Light Rail Study UTA

APPROXIMATE **\$\$\$\$\$**

DESCRIPTION

Would provide 24-hour service between West Valley, Downtown and Airport

- Would support early morning/late night travelers as well as first and third shift workers.
- · Would require "buy out" to relocate rail freight service of one customer just north of Central Pointe Station

IMPROVED

FREQUENCY

HOUSING

BENEFITS



ECONOMIC DEVELOPMENT



IMPROVED TRAVEL TIME





INCREASED

EFFICIENCY

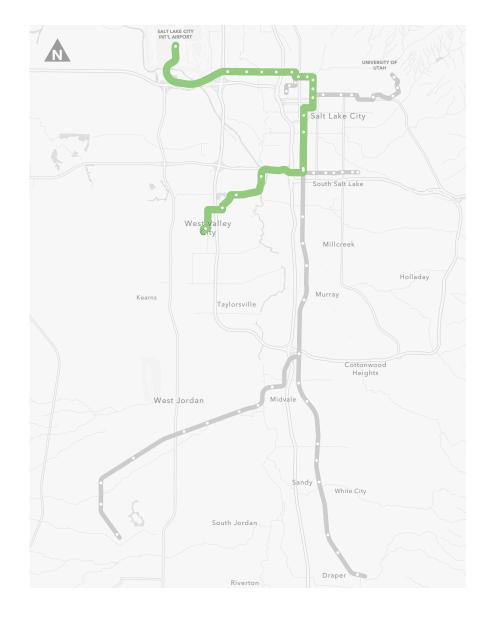
MORE ACCESS TO JOBS, SERVICES, &



IMPROVED RELIABILITY



SERVES NEW MARKETS









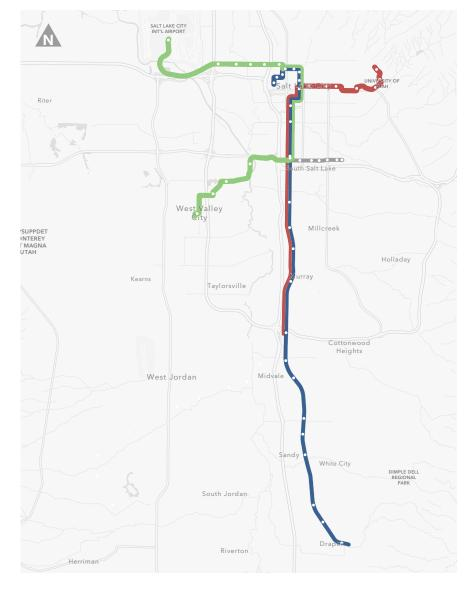
Operate all TRAX Lines Later in Evening and/or Start Earlier in Morning

APPROXIMATE **\$\$\$\$\$**

DESCRIPTION

Requires negotiation with freight railroads using UTA tracks to reduce allowed time for freight service, providing that time to TRAX operation.

• Could apply to full TRAX network except for Red Line, Fashion Place West to Daybreak (too much freight activity there for any change)



BENEFITS



ECONOMIC DEVELOPMENT



IMPROVED TRAVEL TIME



GREATER SERVICE SPAN



INCREASED

EFFICIENCY

MORE ACCESS TO JOBS, SERVICES, & HOUSING

IMPROVED

FREQUENCY





SERVES NEW MARKETS



Future of Light Rail Study

Improve Branch Headways from 15 Minutes to 12 Minutes

APPROXIMATE **\$\$\$\$\$**

DESCRIPTION

25% increase in service all day long,

- Phase 1 Study found signal system can support this
- Separate UTA Study found that traction power upgrades required
- Requires additional fleet

BENEFITS



ECONOMIC DEVELOPMENT



IMPROVED TRAVEL TIME



INCREASED



IMPROVED FREQUENCY

GREATER SERVICE SPAN



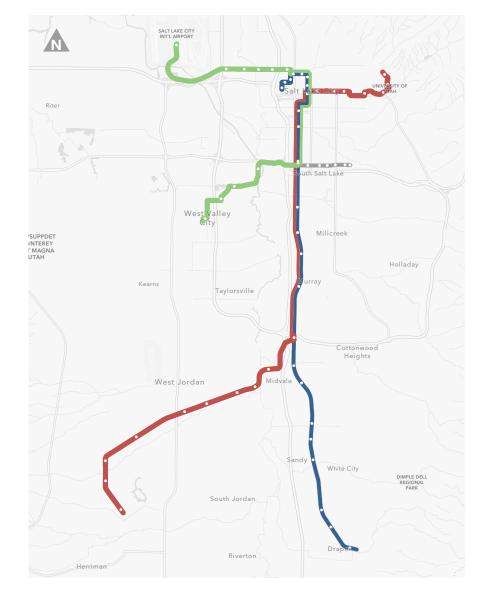
MORE ACCESS TO JOBS, SERVICES, & HOUSING



IMPROVED RELIABILITY



SERVES NEW MARKETS





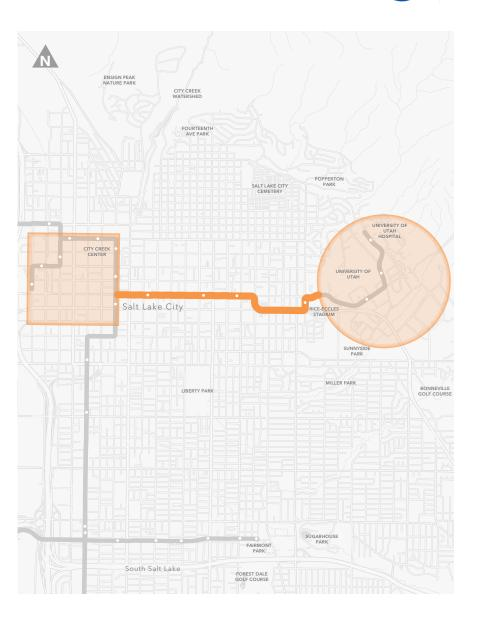
New Direct Service, University to Salt Lake Central

APPROXIMATE **\$\$\$\$\$**

DESCRIPTION

Would provide direct ("one seat ride") service between University and Salt Lake Central, eliminating need to transfer and reducing trip times. Requires additional fleet.

Future of Light Rail Study UTA



BENEFITS



ECONOMIC DEVELOPMENT



IMPROVED TRAVEL TIME



GREATER SERVICE SPAN



INCREASED

EFFICIENCY

MORE ACCESS TO JOBS, SERVICES, &

IMPROVED FREQUENCY

HOUSING



IMPROVED RELIABILITY



SERVES NEW MARKETS



Future of Light Rail Study

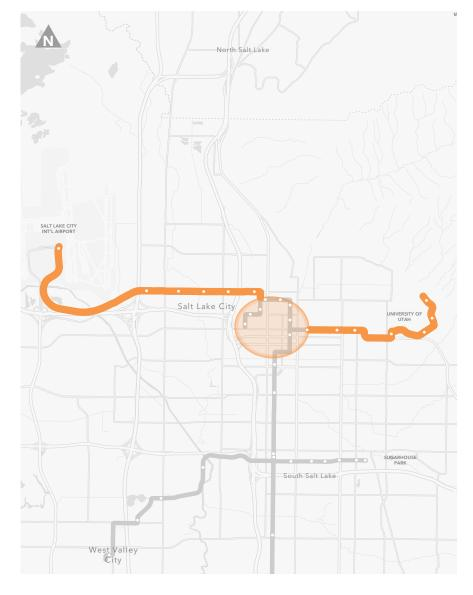


New Direct Service, University to Salt Lake City International Airport

APPROXIMATE \$\$\$\$\$ REROUTE \$\$\$\$\$ NEW

DESCRIPTION

Would provide direct ("one seat ride") service between University and the Airport, eliminating need to transfer and reducing trip times. Could be achieved through a new service or by rerouting existing service. Requires additional fleet.



BENEFITS



ECONOMIC DEVELOPMENT



IMPROVED TRAVEL TIME



GREATER SERVICE SPAN



INCREASED EFFICIENCY



IMPROVED FREQUENCY

MORE ACCESS TO JOBS, SERVICES, & HOUSING





SERVES NEW MARKETS



Connection to Depot / Salt Lake Central

APPROXIMATE **\$\$\$\$\$**

DESCRIPTION

Extend rail line from 400 South to connect with Salt Lake Central station.

BENEFITS



ECONOMIC DEVELOPMENT



IMPROVED TRAVEL TIME





INCREASED

EFFICIENCY

MORE ACCESS TO JOBS, SERVICES, & HOUSING

IMPROVED

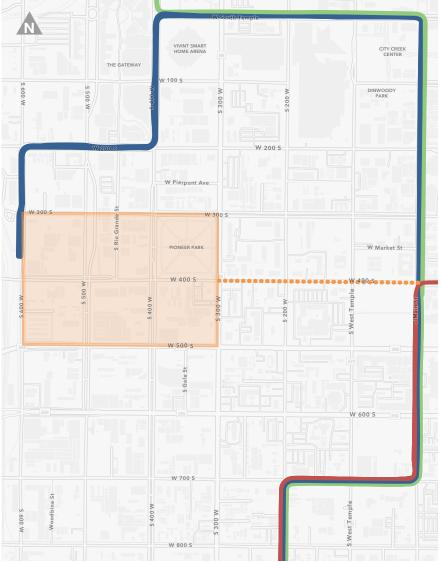
FREQUENCY





SERVES NEW MARKETS







Granary District Along 400 West to 900 South

Future of Light Rail Study

APPROXIMATE CAPITAL COST

DESCRIPTION

Provide an extension through the Granary District. The Downtown Salt Lake City Rail Extension & Connections Feasibility Study included multiple alignment alternatives. One of the current lines would diverge from the existing alignment just north of the Ballpark Station using abandoned railroad right-of-way to 400 West. It would then proceed north along 400 West. Depending on exact alignments, this could either provide a direct connection to Salt Lake Central station or proceed north or east, requiring a short walk for riders to Salt Lake Central station.

BENEFITS



ECONOMIC DEVELOPMENT



IMPROVED TRAVEL TIME



GREATER SERVICE SPAN



INCREASED

EFFICIENCY

MORE ACCESS TO JOBS, SERVICES, & HOUSING

IMPROVED

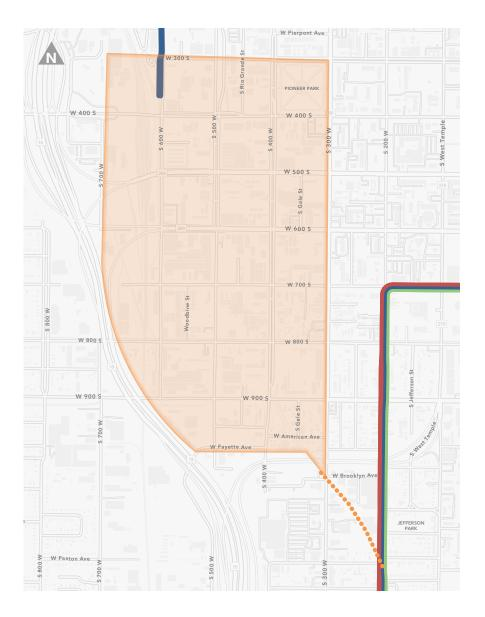
FREQUENCY



IMPROVED RELIABILITY



SERVES NEW MARKETS





Millcreek Streetcar / "Local Link"

APPROXIMATE **\$\$\$\$\$**

DESCRIPTION

Extension of the S-line that would connect Sugar House, Millcreek and Holladay. This is currently under study through the Salt Lake City Local Link Study.

BENEFITS



ECONOMIC DEVELOPMENT



IMPROVED TRAVEL TIME



INCREASED



GREATER SERVICE SPAN



IMPROVED FREQUENCY

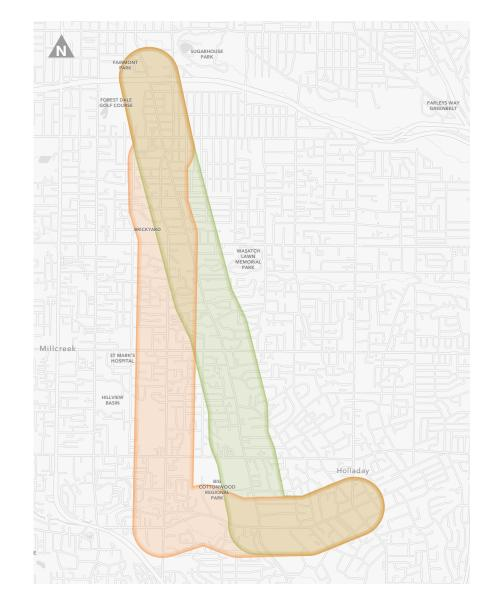
MORE ACCESS TO JOBS, SERVICES, & HOUSING





SERVES NEW MARKETS







Red Line Connection – 1100 East to 900 East Station

APPROXIMATE **\$\$\$\$\$**

DESCRIPTION

Extension of the S-line that would turn north and connect to 1700 South and the Westminster College area and also extend further north, connecting to the 900 East TRAX station. This is not currently under study, but is identified as unfunded in the WFRC Regional Transportation Plan.

BENEFITS



ECONOMIC DEVELOPMENT



IMPROVED TRAVEL TIME



INCREASED EFFICIENCY



GREATER SERVICE SPAN



MORE ACCESS TO JOBS, SERVICES, & HOUSING

IMPROVED

FREQUENCY

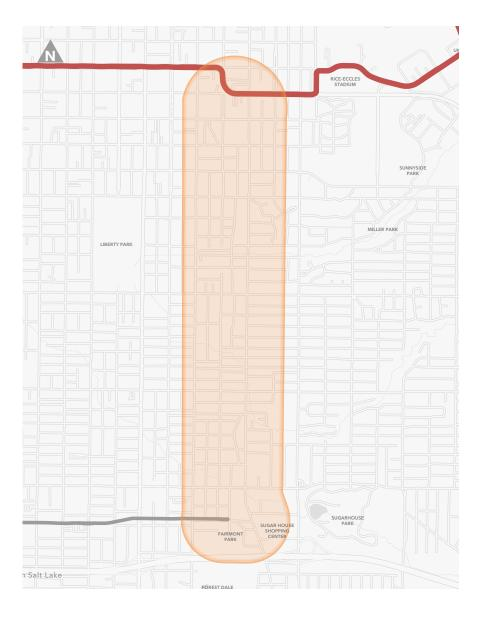


IMPROVED RELIABILITY



SERVES NEW MARKETS







Downtown-University Streetcar - on 100 or 200 South

APPROXIMATE **\$\$\$\$\$**

DESCRIPTION

A stand-alone streetcar line that connects Salt Lake Central Station, downtown Salt Lake City and the University of Utah. Not currently under study, but is identified in the WFRC RTP and has been previously studied by Salt Lake City.

Requires complex rail/rail crossings of existing TRAX and rail connection to support access to vehicle Service Center.

BENEFITS





IMPROVED TRAVEL TIME



GREATER SERVICE SPAN

INCREASED

EFFICIENCY



MORE ACCESS TO JOBS, SERVICES, & HOUSING

IMPROVED

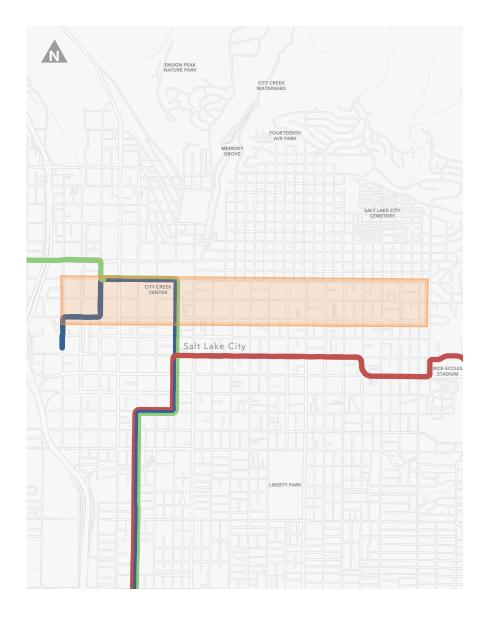
FREQUENCY





SERVES NEW MARKETS







Extension to Research Park from South Campus Drive

APPROXIMATE **\$\$\$\$\$**

DESCRIPTION

Extension that would serve the Research Park Area. Project partners are currently seeking RAISE grant funding to study this extension. This would require a second service to the University of Utah as service to the Medical Center would remain.

BENEFITS



ECONOMIC DEVELOPMENT



IMPROVED TRAVEL TIME



GREATER SERVICE SPAN



INCREASED EFFICIENCY



IMPROVED FREQUENCY



MORE ACCESS TO JOBS, SERVICES, & HOUSING

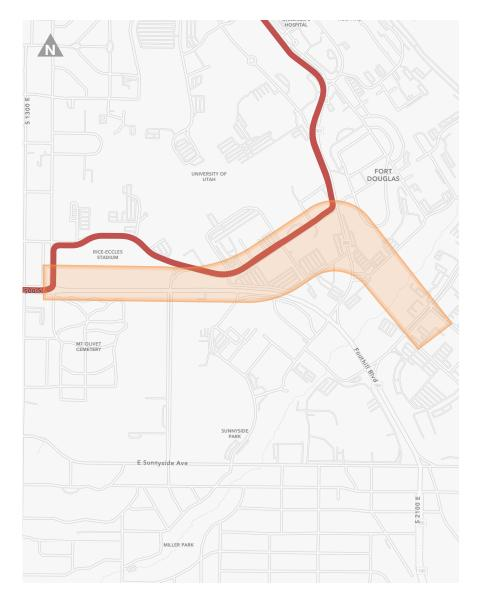


IMPROVED RELIABILITY



SERVES NEW MARKETS







INT-1

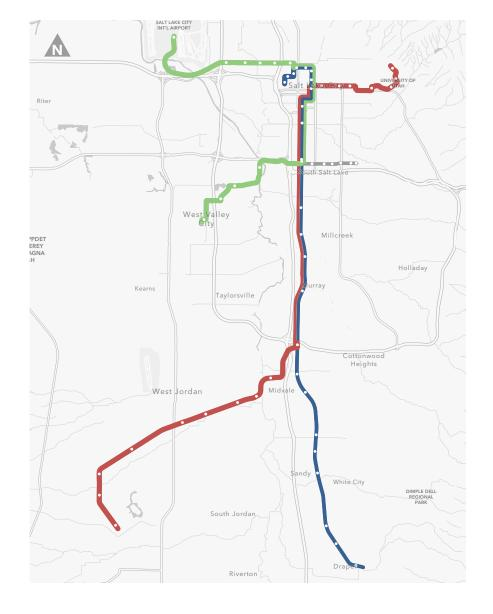
Intersection Priorities - Modest Improvements

Future of Light Rail Study UTA

APPROXIMATE **\$\$\$\$\$**

DESCRIPTION

Additional Salt Lake City and UDOT intersection changes to improve Light Rail priority identified by UTA Light Rail Business Unit, likely to be acceptable even though it may cause additional vehicle delay at these intersections.



BENEFITS



ECONOMIC DEVELOPMENT



IMPROVED TRAVEL TIME





INCREASED EFFICIENCY





MORE ACCESS TO JOBS, SERVICES, & HOUSING

IMPROVED FREQUENCY



IMPROVED RELIABILITY



SERVES NEW MARKETS



INT-2

Intersection Priorities - Medium Improvements

APPROXIMATE **\$\$\$\$\$**

DESCRIPTION

Salt Lake City and UDOT intersection changes to improve Light Rail priority identified by UTA Light Rail Business Unit, may not be acceptable because of the amount of delay it may add to vehicles at these intersections.

SALT LAKE CIT NT'I AIRPOR IN 6 Riter th Salt Lake West Valley Millcreek PPDET EREY AGNA Holladay Kearns Taylorsville Heights West Jordan White City DIMPLE DELL REGIONAL South Jordan

Riverton

Future of Light Rail Study

UTA

BENEFITS



ECONOMIC DEVELOPMENT



IMPROVED TRAVEL TIME



GREATER SERVICE SPAN



INCREASED

EFFICIENCY

MORE ACCESS TO JOBS, SERVICES, & HOUSING

IMPROVED FREQUENCY



IMPROVED RELIABILITY



SERVES NEW MARKETS



INT-3

Intersection Priorities - Extensive Improvements

APPROXIMATE **\$\$\$\$\$**

DESCRIPTION

Salt Lake City and UDOT intersection changes to improve Light Rail priority, likely not acceptable because of the amount of delay it may add to vehicles at these intersections.

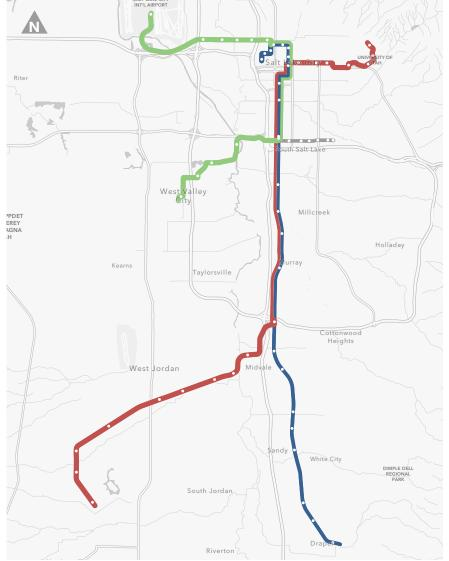
IMPROVED FREQUENCY

MORE ACCESS TO

JOBS, SERVICES, &

HOUSING

sati take dri \$\$\$\$\$ N



Future of Light Rail Study

UTA

BENEFITS



ECONOMIC DEVELOPMENT



IMPROVED TRAVEL TIME



GREATER SERVICE SPAN



INCREASED



IMPROVED RELIABILITY



SERVES NEW MARKETS

